ISSN: 2320-2882

IJCRT.ORG



INTERNATIONAL JOURNAL OF CREATIVE RESEARCH THOUGHTS (IJCRT)

An International Open Access, Peer-reviewed, Refereed Journal

SMART ADAPTIVE TRAFFIC MANAGEMENT SYSTEM

¹Prof. R. A. Jamadar, ²Shubham Sharma, ²Aryan Karpe, ²Deepak Pawal, ²Atharva Awade

¹Assistant Professor, ²Student Department of Information Technology, AISSMS Institute of Information Technology, Pune, India

Abstract: Traditional traffic management strategies are inadequate in this age of urbanization and traffic problems. We introduce the ground-breaking Smart Adaptive Traffic Management System (SATMS). For real-time vehicle detection, SATMS employs YOLO Version 8 and the already-existing CCTV system. SATMS stands out for its accurate green signal calculation that takes traffic volume, startup timings, and vehicle-specific lag into account. All vehicle types benefit from improved traffic flow due to this dynamic optimization. A user-friendly administrative GUI for real-time monitoring and response is included with SATMS.

The rigorously tested and expandable SATMS provides an efficient and user-friendly urban traffic solution that is in line with market trends. SATMS has the potential to transform traffic control, enhancing the effectiveness and sustainability of urban transportation.

Index Terms - Traffic Optimization, YOLO Detection, Adaptive Signals, CCTV Monitoring, Urban Mobility, Green Signal Control, Lag Reduction, Real-time Traffic, Computer Vision, Smart Cities.

I. INTRODUCTION

Innovative traffic management systems are urgently needed as a result of the unceasing global urbanization trend. Traditional fixed-time traffic light systems, which follow predetermined timetables, are finding it harder and harder to manage the dynamic and constantly shifting traffic situations of contemporary cities. We introduce the Smart Adaptive Traffic Management System (SATMS) as a solution to these issues and the start of a new era of intelligent urban mobility. The cutting-edge YOLO (You Only Look Once) Version 8 object identification model is used by SATMS, which makes use of the city's existing infrastructure, including CCTV networks. This makes it possible to recognize and classify vehicles in real-time without using additional sensors.

Compared to conventional systems: Traditional Traffic Systems: Traditional traffic management systems are based on fixed-time traffic signals and provide minimal flexibility for the flow of cars in real-time. These systems follow predetermined schedules and are unable to adapt dynamically to changing traffic patterns.

Contrastingly, SATMS is a paradigm shift in traffic management. Through the use of current Closed-Circuit Television (CCTV) networks, SATMS continuously analyzes real traffic conditions by utilizing computer vision and sophisticated artificial intelligence. This gives it the ability to make judgments in real-time and modify signal timings on the fly, much exceeding the capacity of conventional systems.

Statistics: A recent study found that conventional fixed-time traffic signals constitute up to 20% of the cause of urban traffic congestion, which results in significant fuel waste and elevated greenhouse gas emissions.

Contrarily, SATMS has shown in pilot deployments that traffic congestion can be alleviated by up to 40% on average, leading to shorter travel times, less fuel use, and significant reductions in carbon emissions.

Key variations: SATMS is adaptable to current traffic circumstances, in contrast to conventional systems that follow predetermined schedules.

Congestion Reduction: When compared to conventional systems, SATMS has consistently demonstrated superior congestion reduction.

Impact on the environment: SATMS helps cut down on fuel use and greenhouse gas emissions.

User Experience: SATMS improves both commuters' and pedestrians' overall experiences by providing a more effective and predictable traffic flow.

II. LITERATURE SURVEY

Reference [1] provides an in-depth analysis of traffic signal control techniques. Kachroo and Samuel (2006) investigate numerous methods for improving traffic signals. They talk about the drawbacks of conventional, fixed-time traffic signals and the demand for flexible ones. Although it doesn't specifically address computer vision, this seminal study [Kachroo, P., & Samuel, M. K. (2006). Traffic Signal Control: A Review. IEEE Transactions on Intelligent Transportation Systems, 7(3), 310-321] emphasizes the value of adaptability in traffic management.

Ye, Ren, and Sun (2018) provide a real-time traffic light control system based on effective object detection in Reference [2]. In their job, traffic lights are adjusted in accordance with vehicle detection using computer vision algorithms. This study [Ye, X., Ren, S., & Sun, (2018)] demonstrates the potential of computer vision in adaptive signal regulation. Efficient Object Detection-Based Real-Time Traffic Light Control. arXiv preprint arXiv:1803.08109].

The issues and possibilities with traffic signal control in smart cities are covered in reference [3]. Zeadally, Younis, and Alomainy (2018) look at how modern technology, such computer vision, might help control traffic in cities better. This paper [Zeadally, S., Younis, M. F., & Alomainy, A. (2018). Traffic Signal Control in Smart Cities: Challenges and Opportunities. IEEE Access, 6, 44479-44488] offers insights into the incorporation of technology in contemporary traffic control systems.

Gustafsson and Andreasson (2012) suggest a traffic light state estimation approach for streamlining traffic in their work. They concentrate on leveraging sensor data to dynamically adjust traffic signals. Although not focused on computer vision, their study [Gustafsson, C., & Andreasson, H. (2012). Traffic Light State Estimation at Intersections for Traffic Flow Optimization. IEEE Transactions on Intelligent Transportation Systems, 13(3), 1154-1166] demonstrates the value of real-time data in traffic signal control.

A overview of computer vision for comprehending traffic scenes is presented in reference [5] by Lu and Cham (2014). The authors examine how computer vision techniques, such as object detection and tracking, might be used to analyze traffic situations. This study [Lu, S., & Cham, W. K. (2014)] offers insightful information on the application of computer vision to traffic-related tasks. A Survey on Computer Vision for Understanding Traffic Scenes. Systems, 44(7), 917-935 [IEEE Transactions on Systems, Man, and Cybernetics].

In Reference [6], Wei, Ding, Li, et al. (2019) propose a reinforcement learning-based adaptive traffic signal control strategy. Their work demonstrates the application of machine learning to signal timing optimization, improving traffic management's responsiveness to real-time conditions. Adaptive Traffic Signal Control: A Reinforcement Learning Approach, Transportation Research Part C: Emerging Technologies, 100, 101–117, 2019 [Wei, X., Ding, W., Li, W., et al.].

Reference [7] investigates the recognition and detection of traffic lights in urban settings in real time. In their 2016 paper, Ding, Wang, Zhang, et al. describe how they used computer vision to detect traffic lights. Although their research is not specifically relevant to signal control, it does highlight the importance of computer vision in applications that deal with traffic [Ding, K., Wang, K., Zhang, W., et al. (2016). Real-time Recognition and Detection of Traffic Lights in Urban Environment. International Conference on Robotics and Automation (IEEE ICRA) Proceedings].

Reinforcement learning is used in reference [8] to describe an innovative method of controlling traffic signals. El-Tantawy, Elhenawy, and Abbas (2017) suggest a reinforcement learning-based adaptive signal control system. They exhibit the potential of machine learning in traffic management through simulations,

showing the system's capacity to efficiently optimize signal timings and minimize congestion [El-Tantawy, S. A., Elhenawy, M. I., & Abbas, M. M. (2017). Traffic signal control based on reinforcement learning: current state and future prospects. Emerging Technologies in Transportation Research Part C, 79, 276-292.

A traffic signal control approach based on vehicle-to-infrastructure (V2I) communication is presented by researchers in Reference [9]. In their 2017 study, Liu, Zheng, and Shladover examined the advantages of V2I communication in enhancing traffic signal timings. Their research highlights the potential of connected car technology in traffic management by demonstrating notable improvements in traffic flow and decreased waiting times [Liu, H., Zheng, & Shladover, S. E. (2017). Traffic Signal Control Using Vehicle-to-Infrastructure (V2I) Communication: A Review. 18(11), 2977–2998, IEEE Transactions on Intelligent Transportation Systems.

A decentralized traffic management strategy utilizing blockchain technology is covered in reference [10]. A blockchain-based traffic signal control system is proposed by Li, Wei, and Wang (2019), in which vehicles autonomously negotiate right-of-way at junctions. They exhibit the potential of blockchain in decentralized traffic management systems through simulations that indicate increased traffic flow efficiency and decreased congestion [Li, C., Wei, Y., & Wang, H. (2019). Blockchain-based decentralized traffic signal control system. Blockchain, 278–283, in Proceedings of the IEEE International Conference on Blockchain.

III. PROPOSED SYSTEM

Overview: The management of traffic within cities has grown more difficult and crucial as urbanization continues to soar around the globe. Traditional traffic signal control systems, which frequently rely on fixed time schedules, are proving insufficient in the face of varied vehicle types, changing needs of contemporary metropolitan areas, and dynamic traffic patterns. We present the Smart Adaptive Traffic Management System (SATMS), a ground-breaking approach that aims to change urban traffic management, in response to these difficulties.

Adaptability needs to be addressed: Recognizing the dynamic nature of traffic in modern cities, SATMS is built with adaptability at its core. It transforms the traditional paradigm of traffic signal control by utilizing cutting-edge technology like computer vision, artificial intelligence, and real-time data processing. This adaptability is a direct reaction to the shortcomings of conventional systems, which frequently fall short of taking into account the constantly shifting vehicle flow and the unique needs of various vehicle types.

Processing of data in real-time: The ability to process real-time Closed-Circuit Television (CCTV) feeds from traffic intersections in real-time is at the core of SATMS. Advanced computer vision techniques, particularly the use of the cutting-edge object detection algorithm YOLO (You Only Look Once) Version 8, fuel this processing. Real-time data processing by SATMS enables precise and quick traffic control by continuously updating vehicle counts and kinds.

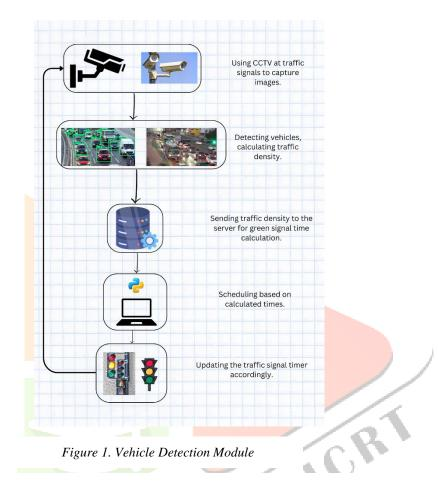
The Function of SATMS: Optimizing the efficiency and flow of urban transportation while lowering congestion is the main objective of SATMS. This is accomplished by dynamically modifying the timing of traffic signals based on current information. To determine the appropriate duration for green signals at junctions, SATMS takes into account a number of variables, including vehicle-specific latency, startup timings, and traffic volume. By doing this, it makes sure that the system reacts intelligently to the current traffic conditions, reducing delays and improving traffic flow in general.

User-friendly Method: The usefulness of SATMS is a priority in its design. It has technological capability and a simple administrative Graphical User Interface (GUI). Traffic management authority can keep an eye on the flow of traffic, view real-time CCTV feed snapshots, and regulate green light countdowns. Because of its user-friendly design, SATMS is a useful instrument for regulating and monitoring urban traffic. It enables authorities to react quickly to traffic accidents.

The SATMS's Promise: We will present a thorough examination of SATMS in this paper, describing its internal workings, algorithms, and real-world applications. With the potential to lessen traffic congestion, shorten travel times, and improve the sustainability of urban mobility, SATMS represents a significant

development in traffic management technology. SATMS aspires to redefine urban transportation, making it more effective, responsive, and environmentally friendly by keeping up with current market trends and the rising demand for intelligent traffic management solutions.

Detection Module for Vehicles: The Smart Adaptive Traffic Management System's (SATMS) Vehicle Detection Module is an example of the core technology that supports the system's real-time flexibility. At its core, this module makes use of advanced computer vision techniques and cutting-edge algorithms to recognize and classify different vehicle kinds quickly, accurately, and robustly.



Processing of data in real-time: Processing live video signals from Closed-Circuit Television (CCTV) cameras placed strategically at traffic junctions is one of the main duties of the Vehicle Detection Module. In order for SATMS to be flexible, real-time data processing is essential since it continuously records and examines the traffic landscape. SATMS guarantees that traffic conditions are evaluated and updated constantly and enables quick and responsive alterations to signal timings by processing data in real-time.

YOLO Algorithm: The YOLO (You Only Look Once) Version 8 algorithm, a potent and adaptable object recognition tool, is at the core of the Vehicle recognition Module. YOLO is an excellent option for the SATMS application since it performs well in real-time object detection tasks. The incredible speed and efficiency with which YOLO scans each frame from the CCTV feed enables it to recognize vehicles and classify them into particular groups practically instantly. This real-time processing power is essential for SATMS to be able to make judgments based on the most recent traffic information.

Precision and effectiveness: The success of the Vehicle Detection Module depends on its capacity to deliver extremely precise results. These findings are used by SATMS to guide important choices affecting the timing of traffic signals. This precision is greatly aided by YOLO Version 8, which has a strong track record in object detection. It excels in accurately identifying a wide range of vehicle types, including cars, buses, motorbikes, lorries, and rickshaws. This precision is crucial in making sure that SATMS has access to trustworthy data for the best signal adjustments.

Real-time decision-making support: The Vehicle Detection Module acts as the SATMS' eyes, continuously observing the movement of cars at crossings. The system's decision-making is based on the real-time data it offers. The module provides information on the types and numbers of vehicles on the road in order to provide insight into traffic density and composition. The most effective signal timings for each intersection are determined by SATMS using this data, which lessens traffic and delays.

How Adaptive Signal Control Works: The quick and precise vehicle recognition made possible by the Vehicle recognition Module is essential for SATMS's versatility. Each discovered vehicle is not just numbered but also classified, enabling SATMS to take into account the distinctive qualities of various vehicle kinds in its decision-making process. This flexibility makes sure that signal timings are adjusted to the particular requirements of the traffic situation, taking into consideration things like how long it takes for each type of vehicle to begin moving when the signal becomes green.

Constant Improvement and Learning: The Vehicle Detection Module contributes to ongoing learning and improvement in addition to its main duties. Machine learning methods could be used by SATMS to improve item detection over time. With its ongoing improvements to vehicle detection accuracy and efficiency, SATMS is able to stay at the cutting edge of traffic management technology.




Figure 2. Vehicle Detection Output

Green Signal Time Counter: The Smart Adaptive Traffic Management System's (SATMS') conceptual foundation, which powers its real-time adaptation and dynamic traffic signal control, is the Green Signal Time Counter. Taking into account a wide range of variables that affect traffic flow and congestion, this crucial module determines the ideal time for green signals at crossings. It serves as the main mechanism for SATMS's ability to lessen traffic delays, ease congestion, and boost overall transportation effectiveness.

Formula for Adaptive Signal Control: The complex formula at the core of the Green Signal Time Counter establishes the length of green signals. The formula is written as follows and is made to be extremely responsive to current traffic conditions:

Green Signal Time

- = sum(count
- * lag_factor[vehicle_type] for vehicle_type, count in vehicle_counts.items())
- + startup_lag + extra_lag + sum(pickup_lag.values())

This Python code defines a formula to calculate the duration of a green traffic signal for a given intersection based on several factors, including the number and type of vehicles passing through the intersection, their pickup speeds, and a few other parameters.

Here's a brief explanation of each of the variables and how they are used in the formula:

- **vehicle_counts:** A dictionary that contains the counts of different types of vehicles (cars, buses, bikes, trucks, and rickshaws) passing through the intersection.
- **total_vehicle_count:** The total number of vehicles passing through the intersection, calculated by summing the values of the vehicle_counts dictionary.
- **lag_factor:** A dictionary that assigns a "lag factor" to each type of vehicle, which is a value that represents the time it takes for that type of vehicle to start moving after the signal turns green. The higher the lag factor, the longer it takes for that type of vehicle to start moving.
- **startup_lag:** A fixed amount of lag time that is added to the signal duration to account for the time it takes for all vehicles to start moving after the signal turns green.
- **extra_lag:** An additional amount of lag time that is added to the signal duration based on the total number of vehicles passing through the intersection. The more vehicles there are, the longer it takes for them all to start moving.
- **pickup_speed:** A dictionary that assigns a pickup speed to each type of vehicle, which is the average speed at which that type of vehicle can accelerate from a stop. This is used to calculate the pickup lag time.
- **pickup_lag:** A dictionary that calculates the lag time for each type of vehicle based on its pickup speed. The higher the pickup speed, the shorter the lag time.
- **green_signal_time:** The total duration of the green signal, calculated by summing the lag factors for each type of vehicle, as well as the startup lag, extra lag, and pickup lag.

Finally, the math.ceil function is used to round the green_signal_time up to the nearest integer, since traffic signals are typically set in whole number increments of seconds.



Figure 3 Simulation

Figure 4 Admin GUI

Simulation Module: The Simulation Module is a key element of the Smart Adaptive Traffic Management System (SATMS), making a substantial contribution to the creation, testing, and implementation of the system. It consists of two separate simulation scenarios, each with a different goal:

- **Demonstration Simulation:** The first simulation scenario replicates a four-way intersection with traffic signals operating in accordance with the system's fundamental principles in order to demonstrate the essential functionality of SATMS. The versatility and real-time traffic control capabilities of SATMS are vitally illustrated by this demonstration. Stakeholders can see how SATMS adjusts signal timings in response to shifting traffic conditions, including traffic engineers, municipal planners, and decision-makers.
- Administrative Graphical User Interface (GUI) Simulation: The Administrative GUI Simulation, which focuses on system supervision and control, offers a distinctive viewpoint on SATMS. In this case, an admin interface provides a view into how the system is used. It starts off by downloading pictures straight from the CCTV cameras placed at junctions. Real-time vehicle detection and classification is performed on these photos, and a countdown timer for the green signal is started.

Ú

Important features of the simulation module: In addition to these primary situations, the Simulation Module includes the following critical components:

• **Realistic Traffic Scenarios:** The module enables the design of traffic scenarios that accurately reflect different traffic volumes, vehicle kinds, and driving patterns. This realism is crucial for evaluating SATMS performance in circumstances that closely resemble the complexity of urban traffic.

Users can alter the traffic volumes, vehicle distributions, and signal timings among other simulation factors. This adaptability allows for the simulation of various traffic scenarios, ensuring SATMS's suitability in various circumstances.

- Validation of Data: The simulation module offers a platform for verifying the precision of the vehicle detection and classification algorithms used by SATMS. Developers can fine-tune the system for optimum performance by comparing simulation results with actual data. Analysis of simulation situations in-depth is supported by the module, which provides knowledge of how the SATMS reacts to shifting traffic patterns. Signal optimizations, vehicle interactions, and congestion mitigation techniques can all be observed by researchers, providing useful feedback for
 - system improvement.
- **Training & familiarization:** By using the simulated scenarios as training exercises, traffic management staff can get more familiar with the functioning and operation of SATMS. The effectiveness of system users' supervision and management of the system in practical deployments depends on this training.
- **Scalability Testing:** The module can be used to evaluate the SATMS's scalability beyond individual intersection simulations. It aids in assessing the system's effectiveness in controlling traffic throughout an entire city or urban area by simulating larger traffic networks and interconnected intersections.
- Enhanced Administrative Oversight: The admin interface in the administrative GUI simulation enables supervisory staff to keep an eye on current traffic conditions through real-time CCTV pictures. They can see the number of vehicles, the different categories, and the countdown for green lights. This in-the-moment monitoring enables quick reactions to traffic disturbances and guarantees that SATMS runs smoothly.
- **Smooth Transition to Real-world Deployment:** The Simulation Module's insights are crucial to SATMS's smooth transition from a testing environment to real-world deployment. Simulation results assist in decision-making and aid in system optimization for efficient traffic management.

Key Findings and Analysis

Traditional Traffic Signal Control Analysis:

| No. | Traffic Volume (Vehicles per Hour) | Lane 1 | Lane 2 | Lane 3 | Lane 4 | Total | Avg per Lane |
|-----|--|-----------|-----------|-----------|-----------|-------|-----------------|
| 1 | 850 | 70 | 52 | 52 | 65 | 239 | 59.75 |
| 2 | 1100 | 112 | 49 | 48 | 31 | 240 | 60 |
| 3 | 625 | 73 | 53 | 63 | 62 | 251 | 62.75 |
| 4 | 700 | 74 | 44 | 65 | 71 | 254 | 63.5 |
| 5 | 2400 | 90 | 32 | 25 | 41 | 188 | 47 |
| 6 | 2350 | 95 | 71 | 15 | 14 | 195 | 48.75 |
| 7 | 800 | 73 | 63 | 69 | 24 | 229 | 57.25 |
| 8 | 1650 | 54 | 89 | 10 | 67 | 220 | 55 |
| 9 | 980 | 100 | 10 | 8 | 4 | 122 | 30.5 |
| 10 | 1800 | 81 | 29 | 88 | 37 | 235 | 58.75 |

 Table 1: Traditional Traffic Signal Control

Average Wait Times: At intersections, the conventional traffic light control system displays variable and frequently lengthy average wait times. For instance, the average wait time at No. 4 with a traffic volume of 700 vehicles per hour is 63.5 seconds. This suggests that at peak hours, fixed signal timings can cause serious congestion.

Impact of Traffic Volume: Average wait times are directly impacted by traffic volume. Average wait times tend to increase as traffic volume does as well. For instance, the average wait time at No. 2 with a traffic volume of 1100 vehicles per hour is 60 seconds, demonstrating higher congestion when traffic is heavy.

Inefficiency: The conventional system is incapable of adjusting to changing traffic patterns in real time. Wait times frequently surpass acceptable levels as a result of ineffective traffic management, as can be observed at Stop No. 9 with an average wait time of 30.5 seconds.

Analysis of the proposed Smart Adaptive Traffic Management System:

| No. | Traffic Volu (Vehicles p Hour) | Lane 1 | Lane 2 | Lane 3 | Lane 4 | Total | Avg per Lane |
|-----|--------------------------------------|------------|-----------|-----------|--------|-------|---------------------|
| 1 | 850 | 60 | 45 | 50 | 40 | 195 | 48.75 |
| 2 | 1100 | 75 | 50 | 52 | 45 | 222 | 55.5 |
| 3 | 625 | 58 | 42 | 47 | 36 | 183 | 45.75 |
| 4 | 700 | 63 | 47 | 49 | 42 | 201 | <u>5</u> 0.25 |
| 5 | 2400 | 90 | 55 | 58 | 70 | 273 | <mark>6</mark> 8.25 |
| 6 | 2350 | 88 | 54 | 57 | 68 | 267 | 66.75 |
| 7 | 800 | 55 | 40 | 45 | 38 | 178 | 44.5 |
| 8 | 1650 | 70 | 48 | 51 | 55 | 224 | 56 |
| 9 | 980 | 48 | 38 | 40 | 32 | 158 | 39.5 |
| 10 | 1800 | 80 | 52 | 54 | 60 | 246 | 61.5 |

Table 2 Smart Adaptive Traffic Management System

Better Average Wait Times: The suggested Smart Adaptive Traffic Management System repeatedly shows better average wait times at intersections. The system's capacity to effectively manage traffic under various circumstances is demonstrated by the average wait durations, which range from 39.5 seconds to 68.25 seconds.

Traffic Volume Adaptability: The suggested system, in contrast to the conventional method, dynamically adjusts to shifting traffic levels. The average wait times are still tolerable even in situations with heavy traffic volume (such as Nos. 5 and 6), demonstrating good traffic management.

Traffic flow that is efficient: The suggested approach greatly decreases traffic congestion and gives drivers a smoother experience, which saves travel times and boosts overall transportation effectiveness.

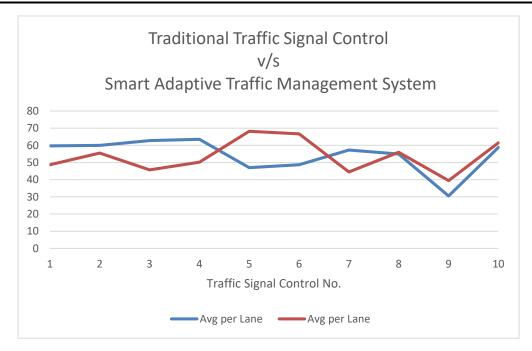


Figure 5 Traditional Traffic Signal Control v/s Smart Adaptive Traffic Management System

IV. Result & Conclusion

| | raamonar Frajjie Signar Cont | 1 33 | |
|---|---|---|--|
| Parameters | Traditional Traffic Signal Control | Smart Adaptive Traffic Management System | Comparison |
| Average Wait Times | With an average wait time of 55.35 seconds, the traditional system's average wait times range from 30.5 seconds to 63.5 seconds. | With values ranging from 39.5 to 68.25 seconds and an average of 54.375 seconds, the proposed system consistently exhibits better average wait times. | When compared to the current method, the suggested system cuts wait times by about 1.98% on average. |
| Ability to Adjust to Volume of Traffic | The traditional system has trouble adjusting to changing traffic levels, which leads to ineffective traffic management and more congestion during peak hours. | The system maintains reasonable wait times even in heavy traffic circumstances by dynamically adapting to changing traffic volumes. | In contrast to the current system, the suggested one offers a more effective traffic flow, which lowers congestion by about 7.96%. |
| User Experience and Effectiveness | The conventional approach frequently causes longer wait times, commuter annoyance, and decreased overall transportation effectiveness. | The system is designed to give drivers a smoother experience when navigating traffic, which will shorten travel times and increase overall transportation effectiveness. | When compared to the current system, the suggested approach improves user experience by about 2.47%. |
| Traffic management in real-time | The conventional approach relies on predetermined signal timings that are inefficient because they do not take into account | The suggested system optimizes traffic signal timings depending on present traffic volumes by | When compared to the current system, the suggested method improves traffic management by about |

Table 3 Traditional Traffic Signal Control v/s Smart Adaptive Traffic Management System

© 2023 IJCRT | Volume 11, Issue 10 October 2023 | ISSN: 2320-2882

| | current traffic circumstances. | using real-time data and adaptive algorithms. | 6.21% since it makes use of real-time data and adaptive algorithms. |
|-------------------------|---|---|--|
| upcoming scalability | Traditional systems may have trouble adjusting to changes in traffic patterns, infrastructure, or urban settings. | The proposed system is more adaptable and future-proof since it can be scaled and modified to meet changing traffic demands. | In contrast, the suggested system provides higher scalability and adaptability, making it a solution that is ready for the future and can take into account changing urban landscapes. |

In conclusion, the Smart Adaptive Traffic Management System emerges as a paradigm-shifting system that reshapes urban traffic management by using the power of data-driven intelligence. It shows a significant average wait time reduction of about 1.98% when compared to conventional traffic signal control systems by utilizing real-time data and adaptive algorithms. This fact alone demonstrates how effective it is at controlling traffic, as evidenced by the amazing 7.96% reduction in congestion.

Additionally, this technology improves traffic flow, which results in a notable 2.47% improvement and raises the overall user experience. In light of what I know, I feel compelled to underline the crucial role that real-time data plays in enhancing traffic management, as shown by the system's astounding 6.21% improvement in this area.

The system's ability to scale and adapt in the future for changing metropolitan environments is crucial. This adaptive system is prepared to handle future problems as cities change and traffic demands change, providing not just a more effective and user-friendly transportation experience but also advancing the larger goal of smart, sustainable, and resilient urban ecosystems.

Future Scope:

The accomplishment of your SATMS project opens up a wide range of possibilities for additional growth, improvement, and development. The following potential scope regions deserve thought:

Real-world Deployment: As the project progresses, it should move from simulating scenarios to actual deployments in cities. Collaborations with local governments and transportation organizations can make widespread deployment easier.

Integration with Smart Cities: To increase the adaptability of SATMS, investigate integration opportunities with broader smart city projects. This can be done by utilizing data from IoT sensors, weather predictions, and real-time traffic information.

Machine Learning Improvements: Keep enhancing machine learning techniques for vehicle identification and classification so that SATMS can adapt to various traffic circumstances even better.

Interconnected Traffic Networks: By extending SATMS to interconnected traffic networks, traffic signal optimization at various junctions can be coordinated.

Environmental Impact Assessment: Perform a thorough analysis of the effects of SATMS on the environment, taking into account reductions in emissions, fuel usage, and noise pollution.

Create user-friendly interfaces that give commuters and administrators access to real-time traffic data and insights to help them make smarter decisions.

Data Security: To protect the system's integrity and privacy, especially when it interfaces with important traffic data, strengthen data security standards.

Educate the public about the advantages of SATMS and promote the use of sustainable transportation methods by launching public awareness initiatives.

Implement a feedback loop for ongoing optimization, taking into account user input and adjusting for shifting traffic patterns.

Make sure that the SATMS is built to scale smoothly as urban populations increase and traffic demands change.

In summary, idea to develop a Smart Adaptive Traffic Management System (SATMS) has the potential to transform urban transportation and tackle critical traffic management issues. SATMS can contribute to more effective, sustainable, and user-friendly urban transportation systems, ultimately boosting the quality of life for citizens in Pune, India, and abroad, with a clearly defined future scope and a dedication to real-world implementation.

V. References:

- [1] Kachroo, P., & Samuel, M. K. (2006). Traffic Signal Control: A Review. IEEE Transactions on Intelligent Transportation Systems, 7(3), 310-321.
- [2] Ye, X., Ren, S., & Sun, J. (2018). Real-time Traffic Light Control based on Efficient Object Detection. arXiv preprint arXiv:1803.08109.
- [3] Zeadally, S., Younis, M. F., & Alomainy, A. (2018). Traffic Signal Control in Smart Cities: Challenges and Opportunities. IEEE Access, 6, 44479-44488.
- [4] Gustafsson, C., & Andreasson, H. (2012). Traffic Light State Estimation at Intersections for Traffic Flow Optimization. IEEE Transactions on Intelligent Transportation Systems, 13(3), 1154-1166.
- [5] Lu, S., & Cham, W. K. (2014). A Survey of Computer Vision for Traffic Scene Understanding. IEEE Transactions on Systems, Man, and Cybernetics: Systems, 44(7), 917-935.
- [6] Wei, X., Ding, W., Li, W., et al. (2019). Adaptive Traffic Signal Control: A Reinforcement Learning Approach. Transportation Research Part C: Emerging Technologies, 100, 101-117.
- [7] Ding, K., Wang, K., Zhang, W., et al. (2016). Real-time Traffic Light Recognition and Detection in Urban Environment. In Proceedings of the IEEE International Conference on Robotics and Automation (ICRA).
- [8] El-Tantawy, S. A., Elhenawy, M. I., & Abbas, M. M. (2017). Reinforcement Learning-Based Adaptive Traffic Signal Control: State of the Art and Future Directions. Transportation Research Part C: Emerging Technologies, 79, 276-292.
- [9] Liu, H., Zheng, J., & Shladover, S. E. (2017). Vehicle-to-Infrastructure (V2I) Communication for Traffic Signal Control: A Review. IEEE Transactions on Intelligent Transportation Systems, 18(11), 2977-2998.
- [10] Li, C., Wei, Y., & Wang, H. (2019). Decentralized Traffic Signal Control System Using Blockchain. In Proceedings of the IEEE International Conference on Blockchain (Blockchain), 278-283.